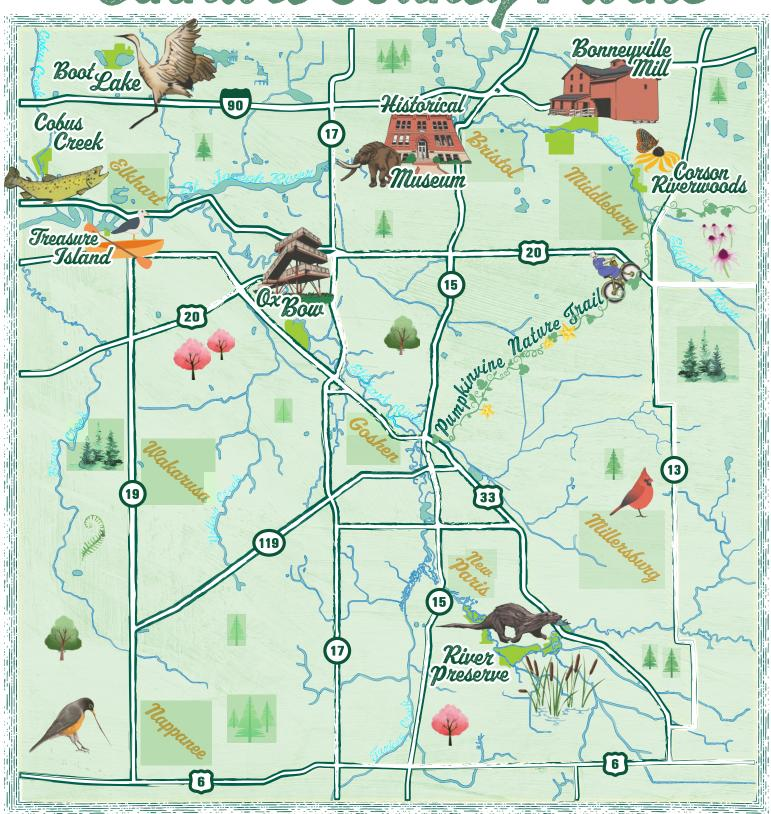


EXPLORE THE Elkhart County Parks





Ox Bom

23033 C.R. 45 • GOSHEN. IN

ACRES: 200



Bonneyville Mill

53373 C.R. 131 • BRISTOL, IN

ACRES: 222



River Preserve

17477 C.R. 46 • NEW PARIS. IN

ACRES: 358



Boot Lake

51430 C.R. 3 • ELKHART. IN

ACRES: 300



Cobus Creek

30680 C.R. 8 • ELKHART. IN

ACRES: 84



Pumpkinvine Nature Trail

COUNTY-WIDE • SEE WEBSITE FOR ACCESS POINTS

MILES: 16.5



Elkhart County Historical Museum

304 W. VISTULA ST. • BRISTOL. IN

TUES−SAT • 9 a.m. − 5 p.m.



Treasure Island

56226 ARMOUR AVE. • ELKHART. IN

ACRES: 4



Corson Riverwoods

12773 C.R. 12 • MIDDLEBURY. IN

ACRES: 82



HOURS

[SUBJECT TO CHANGE WITHOUT NOTICE]

NOTE: BOOT LAKE NATURE PRESERVE CLOSES 1 HR BEFORE ALL OTHER PARKS

JAN / FEB / NOV / DEC

9 a.m. – 6 p.m.

MAR / OCT

9 a.m. – 7 p.m.

APR / SEP

9 a.m. – 8 p.m.

MAY / JUN / JUL / AUG

9 a.m. – 9 p.m.

<u>የ</u> OFFICE

[CLOSED WEEKENDS + COUNTY HOLIDAYS]



MON-FRI

8 a.m. - 4:30 p.m.



LOCATION

211 W. Lincoln Avenue Goshen, IN 46526-3280



574-535-6458



📤 TRAIL INFO

PARKS



Our Mission

INSPIRING CONNECTIONS with CULTURE and NATURE

ELKHART COUNTY PARKS

211 W. Lincoln Ave. Goshen, IN 46526-3280

PHONE / 574-535-6458

FAX / 574-535-6616

TDD / 574-535-6420

WEBSITE / elkhartcountyparks.org **EMAIL** / parksinfo@elkhartcounty.com

DIRECTOR / Ronda DeCaire

DEPUTY DIRECTOR OF PARK OPERATIONS / Bernard J. Cunningham IV

DEPUTY DIRECTOR OF INTERPRETIVE SERVICES / Donny Aleo

ELKHART COUNTY PARK BOARD

PRESIDENT / Klaus Mueller VICE PRESIDENT / Karin Frey SECRETARY / Karen Mackowiak MEMBERS / Robert Kelly, Larry Andrews, John Hardy, & Will Wilson

ELKHART COUNTY COUNCIL MEMBERS

DISTRICT 1 / Douglas S. Graham DISTRICT 2 / Randall D. Yohn DISTRICT 3 / Darryl J. Riegsecker DISTRICT 4 / David L. Hess AT LARGE / Adam Bujalski AT LARGE / Thomas Stump AT LARGE / Steven Clark

OF COMMISSIONERS

PRESIDENT / Brad Rogers
VICE PRESIDENT / Suzie Weirick
MEMBER / Bob Barnes

FRIENDS OF THE ELKHART COUNTY PARKS

MEMBERS / Judy Ferrell, Larry Ford, Patricia Frank, Carol Rayl

ELKHART COUNTY HISTORICAL SOCIETY

PRESIDENT / Wayne Stubbs **VICE PRESIDENT** / Dan Boecher **TREASURER** / John Thompson **SECRETARY** / Rita Parsons-Rice



CONNECT WITH US!

elkhartcountyparks.org



PRODUCTION TEAM

EDITORS / Donny Aleo, Annie Aguirre, Krista Daniels, Marlene Lantzer, Julie Parke

ADDITIONAL CONTRIBUTORS / Ronda DeCaire, Courtney Franke, Sarah Gothe, Andy Langdon

CREATIVE DESIGN / Annie Aguirre

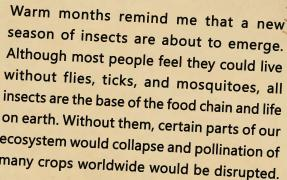
THE COMPASS NEWSLETTER IS A BIANNUAL PUBLICATION OF THE ELKHART COUNTY PARKS.



RESPONSIBLY PRINTED FROM RECYCLED MATERIALS PLEASE RECYCLE.

ON THE COVER / BONNEYVILLE / PHOTO BY JOSHUA PETRILLO





ecosystem would collapse and pollination of many crops worldwide would be disrupted. For many of us who have been fascinated by insects our entire lives, we notice each summer seems to bring fewer butterflies and native bees. It is true. Insect populations have been in decline over the past 50 years. At the Elkhart County Parks, we are doing our best to protect and create natural areas for native pollinators. Preserving land, $removing\ invasive\ species, planting\ native\ trees, and\ sowing\ meadows\ are\ a\ few\ of\ the\ things\ we\ have\ been\ working\ on.$ The new Corson Riverwoods County Park is another great example as former cornfield is being

transformed into a field of native prairie and more than 7,000 tree seedlings have been planted. We hope the next time you visit an Elkhart County Park you are able to take time to notice the little six-legged creatures around you and appreciate their important role in a healthy ecosystem.

Sincerely, DIRECTOR OF PARKS



The Elkhart County Park and Recreation Board wishes to thank the community for their participation in the creation of the 2024-2028 Elkhart County Parks Five Year Master Plan. More than 500 residents took the Community Input Survey and dozens more attended the public meetings and gave input. Reviewing and updating the Master Plan is always an important chapter in developing the park system for the future.



The final plan is a working document for the staff and park board to use as a guide for developing projects and programs as funding opportunities become available.

You can read the current Master Plan on our website at elkhartcountyparks.org

FLASH PATTERNS OF INDIANA FIREFLIES



	00 :	01 :	02 :	03 :	04 :	05 :	06 :	07 :	08	09 seconds
Little Gray Photinus marginellus	÷	Q	•	•	: : : :	•				•
Common Eastern Photinus pyralis	C	7	•		•				•	
Say's Pyractomena angulata		Q	•	•				•	•	
Consanguineous Photinus consanguineus			Q.	•	•			•	•	
Mr. Mac Photinus macdermotti					9		•			
Variable Triple-Flash Photuris versicolor	011	111			•	0011) 11	•	•	001111
Similar Photinus consimilis				0000	10	000			•	
Marsh Imp Pyractomena lucifera	•		Ç Ç			•				



♀ SYMBOL REPRESENTS FEMALE RESPONSE



mon

uns



















sat

fri

thu













FOREST BATHING

SHAKEDOWN SHAKE

CHAIR YOGA

18

17

20

LYRID METEOR

STARGAZE EARLY THIS

[RUNS APR 16-22]

BRIGHT FULL MOON LIGHT INTERFERES WEEK BEFORE THE

MUSEUM SPEAKER

MOSQUITO-EATERS A

LET'S GIVE THESE

DAY

WING OF APPLAUSE.

9

12

WOODEN DOG PIANTER

된

& BOOTS





@

TOTAL ECLIPSE

PARK BOARD MEETING

ROCKS AND FOSSILS

SCAN THE SHORES

GEOLOGISTS

OF THE ELKHART

RIVER FOR COOL



APPRECIATION









TIME TO ROLL UP YOUR GARDENING DAY

NATIONAL

14

SLEEVES AND START

SEASON HAS ARRIVED

DIGGING! GARDEN







28

















ARBOR DAY NATIVE TREE PLANTING A CONSIDER

25



RESOURCES WEBSITE

TO LEARN MORE

DEPT. OF NATURAL

OF THE BRIGHT PINK WILDFLOWERS THAT COLOR OUR WOODS

NAMED IN HONOR

PLACE TO VISIT.

- GARY SNYDER IT IS HOME"

CHECK OUT THE

[RUNS JUN 1-2] FISHING DAY

FREE

FULL MOOM PINK MOON -

EARTH

22

DAY

23













mon













thu

fr!

sat

































TO SEE PEAK ACTIVITY WAKE BEFORE DAWN THRU TONIGHT] $[PEAKS\ MAY\ 5^{rH}]$ SHOWER METEOR

ANIMAL BABIES

ANIMAL BABIES

MUSHROOM

15

NATURE NUTS:

NATURE NUTS:

တ

 \odot



FOR THOSE HARD-

LET'S HEAR IT

MOTHER'S

12

WORKING MOMS!

















BONNEYVILLE MILL FRESHLY-GROUND

WILD EDIBLES

FLOUR MADE AT

BAKING DAY STOCK UP ON

WORLD

INTERNATIONAL

22

23

BIODIVERSITY

DAY FOR

SPECIES WITH THE

DISCOVER LOCAL

INATURALIST APP

YOGA CHAIR 19

MEMORIAL



27

28

CLUB

OTTER DAY WORLD

A CHANCE TO SEE ONE MORNING OR EVENING ELKHART RIVER FOR PADDLE ALONG THE TAKE AN EARLY



• • • • • •



• • •

• • • • • • •

•

•





9

മ

母

WED. BIRD. WALK



 \odot











CHAIR YOGA

NATURE NUTS

NATURE NUTS: ANTS

COUNTRYSIDE ON THE 25-MILE PUMPKINVINE THROUGH THE SCENIC

NATURE TRAIL

RESOURCES WEBSITE

TO LEARN MORE

DEPT. OF NATURAL

CHECK OUT THE

[RUNS JUN 1-2]

FISHING DAY

FREE

FLOUR

CAMPING MONTH

NATIONAL

0

BEFORE THEY'RE SNATCHED UP FOR

THE SUMMER!

CAMPSITES EARLY

BOOK THOSE

BICYCLE DAY

WORLD

TAKE A RIDE

13

CHAIR YOGA

TURTLES ACTIVE

LAYING EGGS

IF HELPING A TURTLE

ALWAYS MAKE SURE

CROSS THE ROAD, TO MOVE IT THE

FOREST BATHING

















MOOM FULL

21

000

CHAIR

YOGA INTHE PARK

SAME DIRECTION IT'S TRYING TO GO!

PARK BOARD MEETING

STRAWBERRY

OPEN HOUSE

JUNETEENTH

BRACE YOURSELVES... HAY FEVER SEASON IS COMING

> THE PEAK SEASON FOR HARVESTING MOON - MARKS

FRESH BERRIES

P.O.W.I RUNNING

50

HISTORIC 25 NAPPANEE

24

23

TRAIL TREKKERS:

FOR THOSE HARD-

LET'S HEAR IT

DAY

FATHER'S

16

WORKING DADS!

BIKEHIKE

28

29





27











EXPLORER DAYCAMP

NATURE

VOLUNTEER DAY

8



CAMERA DAY SAY "CHEESE"! NATIONAL

wea •

Saz

• • •

FIREFLIES **BEGIN TO**

• mon

AND WOODS TO CATCH STROLL IN MEADOWS TAKE A NIGHTTIME THE LIGHT SHOW



EMERGE

BLUEBERRIES READY FOR 9

10

12

MEADOWS FOR A VISIT BOGS OR PICKING

SANDY WOODLAND TASTE OF SUMMER

PARK BOARD MEETING

14



ထ

INDEPENDENCE DAY

(1834) INDIANA'S 1ST RAILROAD



BOOKS 5 &BOOTS

GUIDED TOUR CROSSROADS 0

13

GUIDED

WALKING TOUR

19

YOGA CHAIR

FEATURE GRAIN DAY 20

GUIDED TOUR

PRAIRIE

27

26

GUIDED TOUR CROSSROADS

FULL BLOOM PRAIRIES IN

VISIT BOOT LAKE

CONSERVATION DAY

WORLD NATURE

28

29

CHERISH THE PALE BLUE

"PRESERVE AND

WE'VE EVER KNOWN" DOT, THE ONLY HOME

CARL SAGAN



ADVENTURE 8
BIKE CAMP

MILLER FOR A DAY TRAIL TREKKERS:

CLUB 16

NATIONAL 23

22

TRY EATING SOME WITH YOUR MEAL TODAY - THEY'LL FRESH GREENS

SPROUT DAY GROW ON YOU

FOR ANTLERS SHED BY BUCK MOON - SEARCH THE FOREST FLOORS

FULL MOON

BUCKS (MALE DEER)

RIGHT AFTER SUNSET LOW ON THE HORIZON

BEFORE SUNRISE OR

SCAN FOR MERCURY

ELONGATION MERCURY AT GREATEST

WOODS MUSHROOMS AFTER RAINY DAYS CHICKEN OF THE BRIGHT ORANGE SEARCH FOR THE

OPEN HOUSE P.O.W.I BIKING CHAIR YOGA YOG/ PARK 18

MUSHROOM SEASON

PEAK

CHAIR YOGA CREATURES <u>研 那</u> NIGHT: FIREFLIES 25

RUNS JUL 19-27 J OUR FAIR BOOTH! COME SAY HI AT COUNTY 4-H FAIR ELKHART



WILDFLOWERS AND NATURE PRESERVE TO SEE COLORFUL BUTTERFLIES



•

sat

• •

•

•

Q

BOOKS & BOOTS

•

က











GOVERNOR IS ELECTED

FOR DEEP SKY OBJECTS, LIKE STAR CLUSTERS, GALAXIES,

[BEGINS 7:13 A.M.] SCAN THE NIGHT SKIES AND NEBULAE, NORMALLY

HIDDEN BY MOONLIGHT

TO OFFICE

12

11

INDIANA'S FIRST

JONATHAN JENNINGS, **INDIANA (1816)**

IST GOVERNOR OF

EW MOOM





VOLUNTEER DAY

PERSEIDS PARTY

BIKE HIKE 16

15

CHAIR YOGA

FOREST Bathing

o

 ∞

BUG NIGHT

CHAIR YOGA





PARK BOARD MEETING

13

18

OPEN HOUSE

SOUTHERNMOST PART

OF THE STATE FOR A CHANCE TO SEE ONE






















BIGGEST DISC GOLF WEEKEND

KAYAKING

23

22

PEAK ACTIVITY FOR SINGING

21

INSECTS



FOUNDERS DAY PARK SERVICE NATIONAL

CELEBRATING 108 YEARS! WHAT NATIONAL PARKS DO YOU MOST WANT TO VISIT?



28

CHAIR





















SUN

PAW PAWS READY TO HARVEST

TREE A SHAKE. RIPE PAW PAW FRUIT WILL READILY FALL





HIDDEN BY MOONLIGHT LIKE STAR CLUSTERS AND SCAN THE NIGHT SKIES FOR DEEP SKY OBJECTS, BEGINS 9:55 P.M. NEBULAE, NORMALLY









Fr!

sat

wed











mon

tue

GIVE INDIANA'S BANANA



15

9

18







12





























SEED WALK RAIL TREKKERS:

24

ORANGE GLOW AND AUTUMN SOLSTICE PROXIMITY TO THE - NAMED FOR ITS HARVEST MOON MOON





27

TOURISM DAY OH, THE PLACES YOU'LL GO! WORLD

CREATURES <u>远 证</u> NIGHT: SPIDERS







"AUTUMN IS A SECOND SPRING WHEN EVERY

AUTUMNAL

29

EQUINOX

LEAF IS A FLOWER"

- ALBERT CAMUS





COUNTY'S INCREDIBLE

GO EXPLORE OUR

RIVERS DAY

WORLD

WATER TRAILS. VISIT

30

A MAP OF ACCESS SITES NEIWATERTRAILS.COM FOR TRIP ROUTES AND







BY THE INTERPRETIVE NATURALIST TEAM

What is a solar eclipse?

A solar eclipse occurs when the moon passes between the earth and the sun, temporarily blocking the light, either fully or partially. This year, on April 8, we will be very close to witnessing a total eclipse here in Elkhart County. Due to the alignment and our viewing angle, we will only see 98% coverage, however. To see full coverage or totality, you will have to travel further south. Always wear eye protection when viewing an eclipse as damage to your eyes could occur from direct sun viewing.

I sometimes see two bright lights to the right and left of the sun. What is that?

This phenomenon is called a "sun dog." These bright spots are caused by the refraction of the sun's rays off ice crystals in the atmosphere. It most commonly occurs when the sun is close to the horizon and can be an indicator that rain is on the way. It can appear as a halo or ring around the sun and can form around the moon, if the conditions are just right.

What exactly are the northern lights? Are we able to see them in Indiana?

The northern lights or aurora borealis are caused by electrically charged particles released by the sun called solar flares. Most of these particles are reflected away from earth by the earth's magnetic field but some

escape into the earth's atmosphere and interact with the gasses there. These interactions create the bright lights we see in the sky. Oxygen gases light up as green, which is the most common color seen. Nitrogen lights up as blue, red or pink, and neon lights up as orange. If conditions are just right, we do occasionally see the aurora in Indiana, though it is most common nearest to the north and south poles, where the earth's magnetic field is the strongest.

What is a blue moon? Is it actually blue?

There are two kinds of blue moons – seasonal and monthly. Neither refer to the actual color, but rather their timing and frequency outside the oncea-month format that is typical for the moon cycle. A seasonal blue moon is the fourth full moon that occurs during a season of the year and a monthly blue moon is a second full moon that occurs within a single month. Regardless of the kind, both occur every 2-3 years. Our next blue moon will occur on May 31, 2026.

HAVE A NATURE QUESTION?

SHOOT US AN EMAIL AT PARKSINFO@ELKHARTCOUNTY.COM

CS AIR

As spring temperatures rise, we likely get the urge to bask outdoors. A 45° day might seem warm, but back in autumn, that same temperature may have made you shiver. This magic trick of perspective is called ACCLIMATION. Throughout winter, our bodies become accustomed to the cold. A temperature that gives a feeling of warmth in spring, our summer-warmed skin would find chilly.



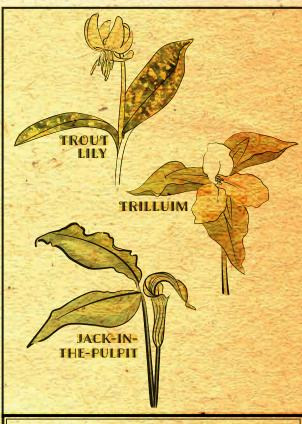
FIRE

April 8th will be the next opportunity to experience a SOLAR ECLIPSE, which happens when the moon passes between the sun and earth, casting a temporary shadow from the light of day. Here in Elkhart County, we will see 98% of the eclipse. For a total eclipse we will have to travel a few counties to the south. It is important to not look at the sun unless wearing certified solar viewing glasses.

> WATER



The Elkhart River is a vital part of our ecosystem. Some of the creatures that live in the river are called MACROINVERTEBRATES, and each has a different tolerance to pollution. Try finding a snail shell by the river and hold it in your hand with the tip of the shell pointed away from you and the opening towards you. If the opening is on the right, that snail species is very sensitive to pollution. Their presence tells us the water is healthy.




EARTH 4

SPRING EPHEMERALS are a good challenge to walk slowly and look patiently. Try taking a walk in the woods to find each of these small wonders:

- HARBINGER
- SPRING BEAUTY MAYAPPLE • DUTCHMAN'S
 - LARGE-
- OF SPRING • BLOODROOT
- **BREECHES**
- HEPATICA
- JACK-IN-THE-PULPIT
- TRILLIUM
- CUTLEAF
- TWIN LEAF
- **BELLWORT** • TROUT LILY

FLOWERED

• WILD GINGER TOOTHWORT



- SPACE - *

Each summer, earth passes through debris the comet Swift-Tuttle left in our orbital path. METEORS light on fire as they enter earth's atmosphere, creating a light display of shooting stars. If you find yourself wishing for a way to celebrate this phenomenon with other people, check out the Perseids Party at Bonneyville Mill County Park on August 9th.



OUTDOOR APPS

The idea of using your phone to enjoy the outdoors may sound like a weird concept, but for many of our park naturalists, a smartphone app can be just as handy as bringing along a compass or pocket field guide. Here are a few of our favorites.

BUDDING BIRDERS



MERLIN

Merlin is designed to coach birders of every level on the different ways to identify birds. A step-by-step guide walks you through your mystery bird I.D. by size, shape, color, and behavior. The app can also detect a species by photo, or by the sounds your phone mic picks up.

NATURE FINDERS



SEEK

A field guide for pretty much everything, Seek is fantastic to have on hand while out exploring and getting familiar with the flora and fauna you encounter. The photo I.D. tool is surprisingly accurate and suggests species based on visual field marks and nearby observations.





SKYVIEW

This app quickly pinpoints the light sources and I.D.s the closest stars and planets using your phone's camera. The map displays objects within your visual range, making it easy to track down what you're actually seeing in the sky. Once centered onscreen, a caption reveals what object you're looking at, or you can tap it for more info.

BIRDSEYE



Ever wanted to go find a specific bird? This app does just that. Birders can see a list of birds recently seen in their area, along with a map of GPS pins where each was found. Use the "Browse by Location" section to find out what birds have been observed at a specific site and what months they are most frequently found there.

INATURALIST



Seek's big sister, iNaturalist is part field guide, part research network. It uses the same I.D. tools as Seek, but lets you to share your observations with the community. Even if you're not 100% sure on an I.D., fellow iNaturalists will help confirm or make alternate suggestions, so it's a great way to quickly learn new species.

CLOUD-A-DAY



A handy guide to better understand all that "weird weather" we've been having. Cloud-a-Day walks you through the different clouds types, how to pick them apart, and what weather is tied to them. Along with cool visuals and info on curious weather phenomena, this app will definitely broaden your view of the skies.



NO-BAKE ENERGY BITES

[MAKES 20-25]

BASE MIXTURE:

- 1 Cup Rolled Oats (Bonneyville Mill Scottish Oats Work Great!)
- ½ Cup Creamy Nut or Seed Butter (Peanut, Almond, Sunflower, Cashew, Hazelnut)
- 1/2 Cup Ground Flaxseed
- ½ Cup Natural Sweetener (Honey, Agave Maple Syrup)

ADD-ONS (2 CUPS):

Mix and match any of the ingredients below to make the perfect snack. Adjust proportions to taste, but keep the add-on mix under 2 cups.

[For Crunch]

- ¼ Cup Diced Nuts (Almond, Macademia, Cashew, Walnut, Hazenut)
- 2/3 Cup Shredded Coconut
- 1 Tbsp. Seeds (Chia, Sesame, Hemp, Pumpkin, Sunflower)

[For Sweet]

 ½ Cup Chocolate Chips or Mini Candy Pieces (M&Ms, Peanut Butter Cups, Chocolate Bars, Cookie Crumbles)

[For Zest]

- 1/4 Cup Dried Fruit (Blueberries, Raisins, Cranberries, Strawberries, Cherries, Apples, Banana, Mango, Apricot, Dates, Etc.)
- 1 Tbsp. Lemon Zest or Juice

[Seasonings]

• Pinch of Seasonings (Vanilla, Cinnamon, Pumpkin Spice, Sea Salt, Cacao Powder, etc.)

[DIRECTIONS]

- Stir all ingredients in a large mixing bowl.
- ➤ Cover bowl and chill in fridge for 1-2 hours, or until the mixture is firm (This will help the mixture stick together in the next step).
- Roll mixture into 1-inch balls.
- Serve immediately or store in a sealed container in the fridge for up to 1 week or freezer for up to 3 months.



CORSON RIVERWOODS

BY RONDA DECAIRE, DIRECTOR -



The fall of 2023, the Elkhart County Parks opened the gates to Corson Riverwoods County Park and welcomed walkers and nature browsers to the newest addition of the County Parks. The concept of the park grew in its infancy as a gift from the late Mr. Tom Corson, the founder of Coachmen and a local philanthropist. He gifted the 82 acres of property to the Elkhart County Parks in

2018, a year before he passed away. Over the past five years the department has been raising funds by writing grants and seeking donors, as well as designing and developing the property. The pandemic delayed some of the grant releases and construction, but the project moved forward with the completion of the parking lot and looped trails in the fall of 2023.

Over the coming year, new additions will take place such as the installation of a Pollinator Playpath, which includes a series of four play areas along a mile walking route to help families move together, as well as a modern restroom, small shelter, picnic areas, and interpretive signage.

The park is located at the junction of County Road 37 and County Road 12, northwest of Middlebury.





FOUND SPECIES

SIGNS OF A HEALTHY ECOSYSTEM

The presence of certain species can be a sign of a healthy habitat. While there is still much restoration work to do at Corson, here are a few species seen on-site that are promising for the future health of the park:



THRIVE? HELP US
RESTORE THEIR
HABITAT AT OUR
UPCOMING EVENT.

WANT TO HELP THESE SPECIES

VOLUNTEER — DAY

AUGUST 10 10 AM-12 PM REGISTER BY: AUGUST 5

WORK WITH PARK
STAFF TO CLEAN UP
IN THE WOODS OF
OUR NEWEST PARK
PROPERTY. PLAN
TO BRING WATER,
WORK GLOVES, AND
INSECT REPELLANT.
SNACKS WILL BE
PROVIDED.

SCAN CODE TO SIGN UP!



SOLITARY SANDPIPER








VESPER SPARROW









DOING GOOD HISTORY IS AN ONGOING PROCESS OF ASKING QUESTIONS. PHOTO COLLECTIONS CAN BE ESPECIALLY EVOCATIVE, BOTH ANSWERING AND SPARKING QUESTIONS ABOUT THE PAST. THIS IS THE BIG IDEA THAT UNDERPINS THE NEWEST EXHIBIT AT THE ELKHART COUNTY HISTORICAL MUSEUM, CLUES THROUGH THE LENS.

At its core, history that leaves a lasting impact is an ongoing process of asking questions. Historians investigate, evaluate, and question sources to create as complete an understanding of the past as possible. As time passes, new sources are often discovered that call for a reexamination of what we believe. It is through this reexamination that historians validate or revise our perceptions of history.

Clues Through the Lens encourages visitors to participate actively in this process. Using the museum's image collection, museum staff selected pieces that document our past and have examined them with the most up-to-date knowledge of sources and information. Visitors to the exhibit are


encouraged to think about how they view these images and the thoughts they spark in their minds.

Themes explored in the exhibit include values, perceptions, and changing land-scapes. The exhibit outlines the history of photography and includes several interactive features such as a matching game to help people date photos, photo puzzles, and an invitation to write captions for interesting images from the collection. Also in the gallery will be a computer station for delving deeper into the museum's photo collection through our site on Indiana Memory: https://indianamemory.contentdm.oclc.org/digital/collection/p16066coll63

This photograph shows a holiday celebration in Elkhart. Notice Santa in the foreground. When you visit Clues Through the Lens, you can explore clues like clothing to date this and other images.

ECHM invites you to visit the museum and check out *Clues Through the Lens*, which will be open though 2026. It may just change how you understand our history.

Underwriting for Clues Through the Lens provided by the Elkhart County Convention and Visitors Bureau, Robert Weed Corporation, Mr. Bob Martin / THOR Industries, Centier Bank, and the Elkhart County Historical Society.



Address 53373 C.R.131 BRISTOL, IN

Mill Hours
TUESDAY-SUNDAY
10 A.M.-5 P.M.
APRIL 16

APRIL 16
—THRU—
NOVEMBER 10

Phone 574.825.9324

-LIMITED EDITION-BONNEYVILLE MILL FLOUR

BY COURTNEY FRANKE, MILL MANAGER

If you have visited Bonneyville Mill on a Feature Grain Day, you have experienced grinding demonstrations of a specific grain accompanied by baked samples made from that particular flour. In 2024, all Feature Grain Days will highlight grinding demos and samples of grains not normally part of our grain line up. These different grains will be milled one day only during the 2024 season. The limited edition flour will be offered for sale until it is gone. The featured grains for 2024: Durum Wheat, Barley, Triticale, and Blue Corn.







DURUM WHEAT

The hardest of the hard wheats. It has a relatively high protein content but is not the best choice for recipes that use yeast as the leavening agent. Modern food industries use durum to produce a variety of pasta and pizza dough. With a slightly nutty, wheat flavor, Durum is a good source of protein, phosphorous, magnesium, manganese, and selenium.

BARLEY

One of the earliest cultivated grains. Cultivation began 10,000 years ago. The food industry uses barley for malt in beer and vinegar production. Barley flour is good in cookies, muffins, quick breads and pie crusts. Barley is a good source of protein, dietary fiber, thiamin, magnesium, and manganese.

TRITICALE

A relatively new grain hybrid. It is a cross between wheat and rye. Experimentation with triticale started in the 1800s. Triticale takes advantage of the high yield potential of wheat and the hardiness of rye. Flour uses include bread, crackers, and pie crusts. Triticale is a good source of protein, phosphorous magnesium, and manganese.

BLUE CORN

One of several varieties of Flint Corn. Blue Corn is grown mostly in the southwestern United States and Mexico. Blue Corn has a lower glycemic index than Yellow Corn. It also has a slightly higher protein content. Blue cornmeal can be used in any recipe calling for yellow or white cornmeal. It is particularly well suited for making tortillas, chips, and atole (a hot, corn-based beverage).



DISC GOLF CELEBRATES

35 YEARS AT OX BOW

BY RONDA DECAIRE, DIRECTOR

ver the past year, staff and volunteers at Ox Bow County Park have been busy seeking donors and coordinating work days to make improvements to the Ox Bow Flying Disc Sanctuary. This fundraising endeavor is being led by volunteer and disc golf aficionado Jason Samuel, who helped raise more than \$15,000 to support the renovation of the 24-hole course that was opened in 1989. In addition, the Community Foundation of Elkhart County recently granted \$10,200 towards the project.

The Ox Bow Disc Golf Sanctuary has truly been a volunteer led initiative from the start when Dan Shenk and Jim Ingold approached the Elkhart County Park Board in the



late 80s to create a course for the Michiana community. Hundreds of people use the course each month year-round, and it is home to many fundraising tournaments for the community.

The Flying Disc Sanctuary is receiving a facelift with new baskets, larger concrete pads, modern signage, as well as other repairs and alterations. Donors will have their names placed near the hole they sponsored. A "Biggest Disc Golf Weekend" on August 16–18 will celebrate the 35th anniversary of the Sanctuary, and the accomplishments of the community and staff who worked to improve this well-loved disc golf course.



PAST & PRESENT VOLUNTEERS

Dan Shenk (left) and Jim Ingold (right) are joined by Jason Samuel (center)



LKHART COUNTY is blessed with an abundance of rivers, lakes, and streams, and reminders of how these waterways have shaped our region are everywhere. Even the names of our county and its largest city are named after one – the "Elkhart" River.

THE ELKHART RIVER

From the high ground, the river may seem deceptively small, but for those who take the time to trace its winding corridors, canals, and tributaries, the raw power of this life-giving waterway is clear. What the river makes up for in depth is nearly 700 square miles of water draining into the St. Joseph River Watershed. The Elkhart River enters the county from the southeast and flows northwest until it reaches the confluence with the St. Joseph River in downtown Elkhart.

The Elkhart River has always been an important resource for the region, with historical and cultural connections that run deep. The Miami and Potawatomi peoples hunted, traveled, and lived along its bountiful banks. As pioneers arrived and settlements grew, farmsteads and fledgling industries worked to harness the power of the river for milling and transportation. Remnants of these bygone eras are still visible in the landscape at sites like Benton and Baintertown in River Preserve County Park. Fragments of the Wyland family mills - some of the first in the county - can be seen along the canals of River Preserve. Zipping south on US-33, commuters may also pass the historic site of the Benton Ford "Gateway of Pioneers", without ever realizing it. A historic landmark just south of Goshen at the Benton Landing marks the crossing site on the "Old Ft. Wayne Road."

The Elkhart County Parks is fortunate to be stewards of several properties along the Elkhart River, including River Preserve County Park and Ox Bow County Park.

THE RIVER TODAY

The stretch of the river between the Cities of Goshen and Elkhart is a paddler's dream. The swift current, tree-lined corridors, and abundant wildlife bring a the feeling of solitude and adventure in an urban setting. Paddlers can put in upstream at a Goshen City Park, float down to Ox Bow County Park, then on downstream to the Elkhart Environmental Center, and finally, into one of several Elkhart City Parks. This stretch of river from Goshen to Elkhart provides a multitude of trip options.

The only thing standing in the way, or in this case, floating in the way, was what was dubbed "the mother of all log jams" by local paddlers.

THE JAM

The natural course of the river in this area with its tight or "Ox Bow" curves, the increase in the quantity or flow of water and the devastation wrought to a local tree species by the invasive emerald ash borer have been theorized to be contributors to the increasing size and frequency of log jams on the river.



The log jam just downstream of Ox Bow Park boundaries had been building up for decades, but by the spring of 2021, calls and questions on the log jam started trickling in.

The Indiana DNR defines a log jam as "restricting the flow or conveyance of natural streams and ditches which can cause increased flooding, destruction of property and wildlife habitat, and erosion and sedimentation." While we didn't experience wide scale flooding from this log jam, it did pose a huge safety hazard for folks recreating on the river, and altered habitat with erosion. Temporarily, the parks department installed warning signage and provided an alternate portage route, as well as closing the Ox Bow Park launch to downstream paddlers. In early 2023, park admin staff called a meeting with our fellow education, recreation, and other stakeholders on the Elkhart River asking for advice and a plan to tackle this collective problem. The Elkhart County commissioners responded swiftly with their willingness to help, which was followed by the county council's support. Park staff worked together with neighbors and an experienced contractor to implement and execute a plan to remove the log jam and debris and reopened the river for safe passage this past fall.

THE VISION

The value of the Elkhart River is clear. In a post-pandemic world, outdoor exploration has become increasingly valued, and with the expansion of paddling, fishing, and other forms of water recreation, the drive to explore our natural places will only continue to grow. The Elkhart County Parks' mission is "Inspiring Connections with Culture and Nature." We strive to fulfill this by preserving and maintaining park land, developing and delivering hundreds of programs and events for thousands of residents, and by activating our green and blueways. See you on the river!



NEW STAFF WE HAVE SOME NEW FACES HERE AT THE PARKS! **SPOTLIGHT**

RECENTLY, WE CAUGHT UP WITH TWO OF OUR NEWEST STAFF TO GET TO KNOW THEM A LITTLE BETTER.

· SARAH GOTHE · **Interpretive Naturalist**



How long have you worked in the field of Nature / Parks? People have been paying me

to be outdoors for 9 years.

If you could be a tree. which would you be? An Osage Orange so I could eat chainsaws.

What's one thing you

look forward to at the **Elkhart County Parks?** I'm ready to observe one place for a really long time and notice subtle changes of the land, flora, and fauna. Being able to share

that with others gives me hope.

Do vou have a memorable park interaction?

Along the Appalachian Trail, I noticed a large tree that was hollowed out at the base. For some reason, I was inclined to inspect the decay closer. On my hands and knees, I peered up inside the hollow. While the tree still looked very much alive on the exterior. the interior of the trunk was a cavity tall enough for a person to stand up in. So that's just what I did. Contorting my body through the hole at the base, I was able to stand upright inside the tree. Standing there in the dark musk, the cavity was a sound amplifier for my heartbeat recovering from the struggle to enter into the secret portal of becoming a tree.

• DAVID STORY • Ox Bow Park Manager



How long have you worked in the field of Nature / Parks?

I've happily worked in this field since October of 1995.

If you could be a tree, which would you be?

A Red Oak. They are longlived, steady, and sturdy.

What's one thing you look forward to at the **Elkhart County Parks?**

There's a lot to look forward to... working with the amazing staff and being immersed in the beauty of the property and nature's design.

Do you have a memorable park interaction?

My favorite projects have been taking a forgotten and broken space and making it better and more accessible for the public's eniovment. A specific example would be replacing a walking bridge in a park, creating access and space for engagement with the beauty of our natural spaces.



Take part in a special event or work day for a fun and rewarding way to get outside and give back to the Elkhart County Parks.

2024 LINEUP

APR 20 EARTH DAY GARDEN CLEANUP DeFries [10 AM-12 PM]

MAY 4 **COBUS GARDEN CLEANUP**

Cobus [10 AM-12 PM]

MAY 25 **BENTON CANAL CLEANUP**

Benton Spillway [10 AM-12 PM]

JUN 30 **BENTON CANAL CLEANUP**

Benton Spillway [2 PM-5 PM]

AUG 10 **CORSON CLEANUP** Corson [10 AM-12 PM]


OCT 12 DEFRIES GARDEN CLEANUP

DeFries [10 AM-12 PM]

NOV 16 BOOT LAKE BITTERSWEET REMOVAL Boot Lake [10 AM-12 PM]

- LEARN MORE -

ELKHARTCOUNTYPARKS.ORG/VOLUNTEER



...Find your Nature Nook



Let nature's beauty brighten your next group gathering! We've got the space - all that's left is to bring some good food and good company to enjoy it with.

Reserve

Book Your Cozy Spot ELKHARTCOUNTYPARKS.ORG/RESERVE

		. /	1110	DEPOS TO STATE TO	
OX BOW	Z. Z.	CAPA		1/2	RATE
*OX BOW HAUS	ENCLOSED	50	✓	\$100	\$165
FISHERMAN'S CAMP	COVERED	75	✓		\$120
COFFEE TREE	COVERED	50			\$75
HONEY LOCUST	COVERED	75			\$95
BLACK MAPLE	COVERED	50			\$75
COTTONWOOD	COVERED	75	✓		\$125
STABLE	COVERED	110			\$125
RED PINES CAMPFIRE	OPEN AIR	50			\$25
HICKORY HILL CHAPEL	OPEN AIR	50			\$75
COBUS CREEK					
COBUS SHELTER	PARTIALLY ENCLOSED	100	✓	\$100	\$200
MUSEUM					
AUDITORIUM	ENCLOSED	300	✓	\$250	\$350

BONNEYVILLE MILL	Z.	CAPA		DEPO TO	RATE
BALDWIN ONE-ROOM SCHOOLHOUSE	ENCLOSED	35	~	\$100	\$150
*BRIAR PATCH	PARTIALLY ENCLOSED	150	✓	\$100	\$120
FEEDLOT	COVERED	150	✓		\$150
MEADOW	COVERED	50			\$60
LOOKOUT	COVERED	50			\$60
KUM MOL RIE	COVERED	100			\$85
RIVER PRESERVE					
BAINTERTOWN	COVERED	50			\$50
BENTON	COVERED	25			\$30
DEFRIES GARDENS [WEDDING CEREMONIES]	OPEN AIR	50		\$250	\$225

FOR PARK INFORMATION & HOURS. SEE PAGE 3 * UNAVAILABLE DEC.1-MARCH 14

